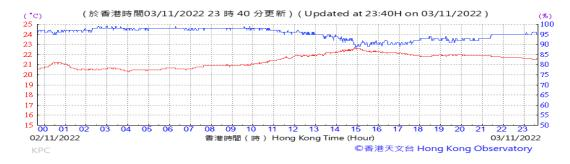
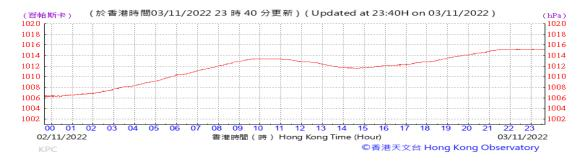
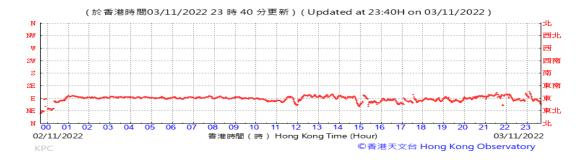
Table D-1: Extract of Meteorological Observations for King's Park Automatic Weather Station in the reporting quarter



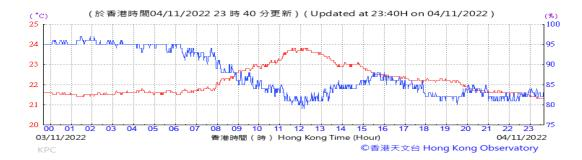
#### Pressure:



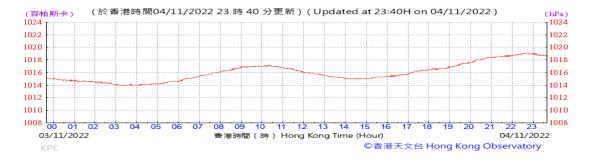
### Wind Direction:



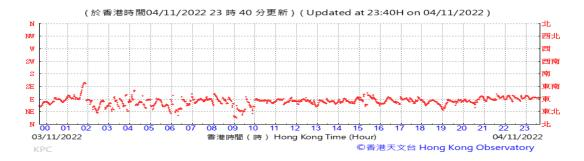


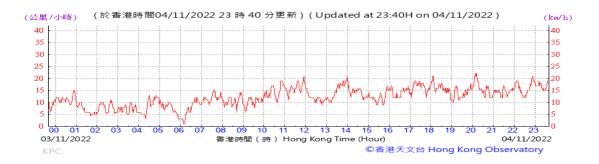


#### Pressure:



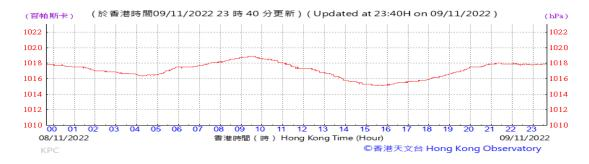
### Wind Direction:







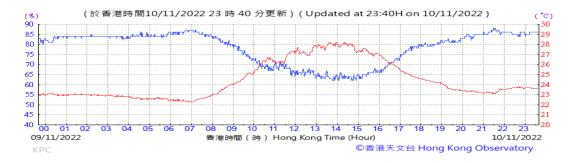
#### Pressure:



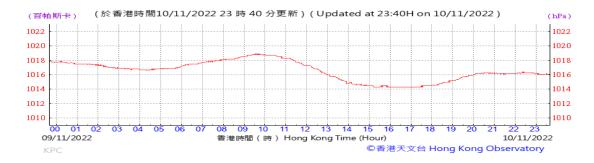
### Wind Direction:



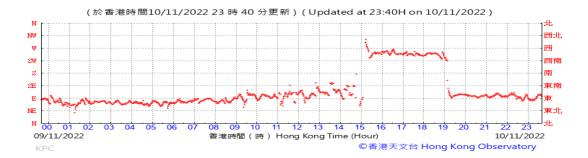




#### Pressure:



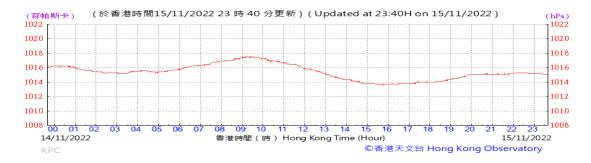
### Wind Direction:



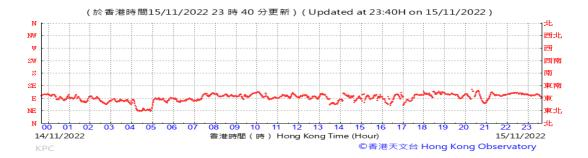




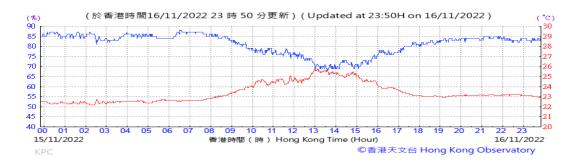
#### Pressure:



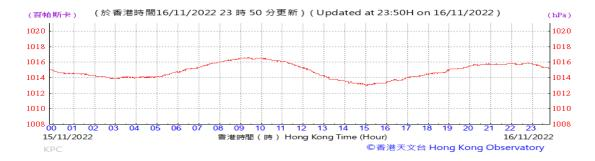
### Wind Direction:



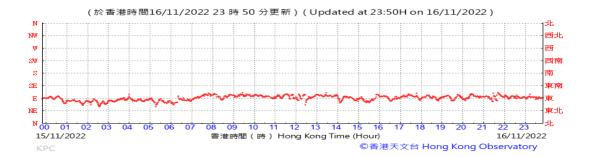


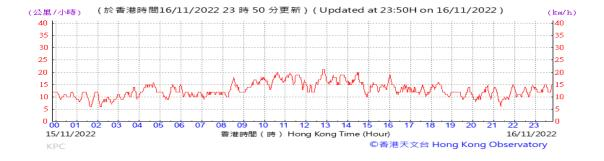


#### Pressure:



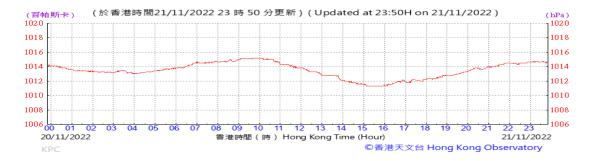
### Wind Direction:



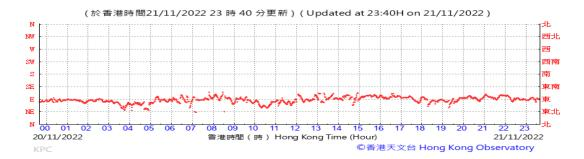




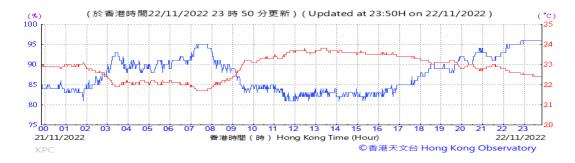
#### Pressure:



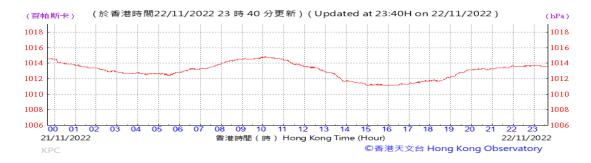
### Wind Direction:



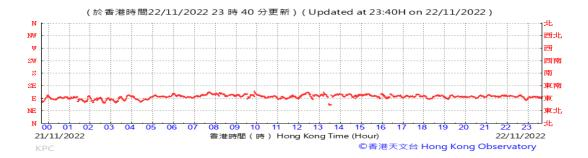


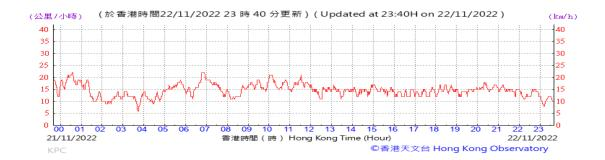


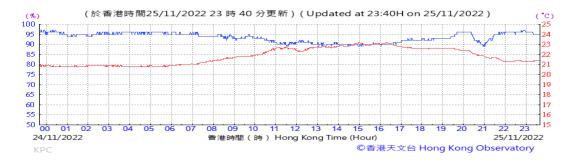
#### Pressure:



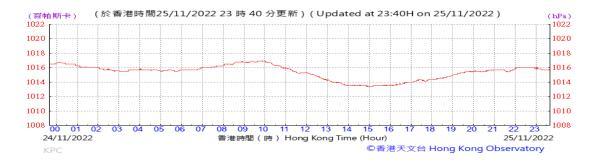
### Wind Direction:



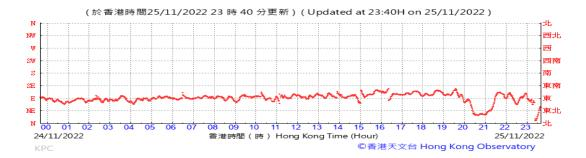




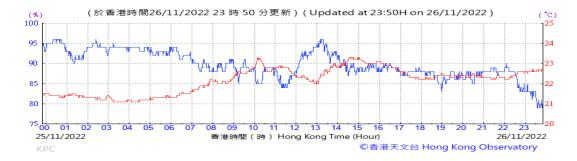
#### Pressure:



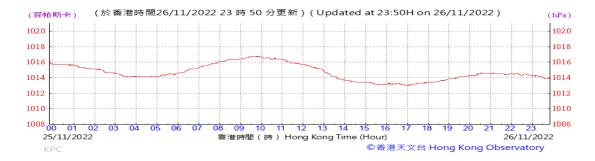
### Wind Direction:



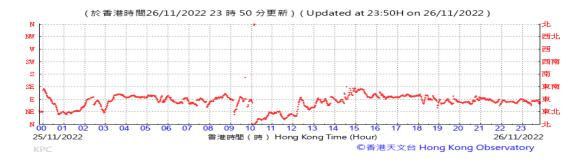




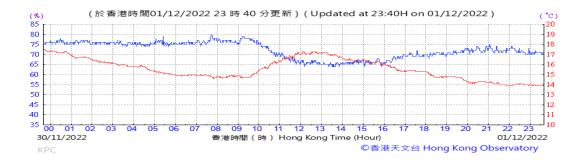
#### Pressure:



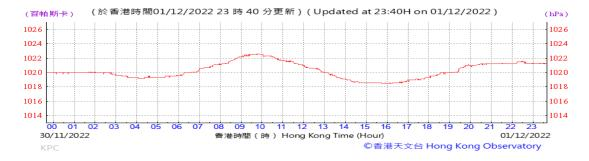
### Wind Direction:



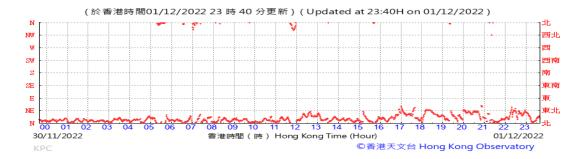


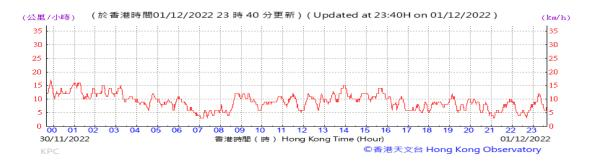


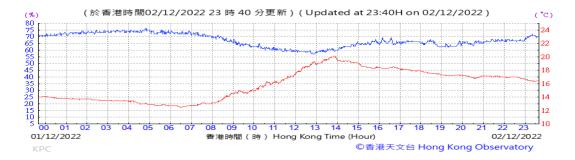
#### Pressure:



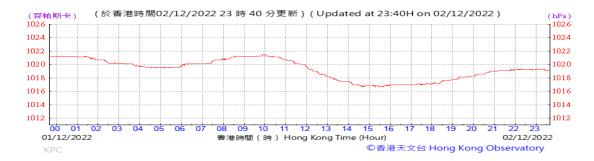
### Wind Direction:



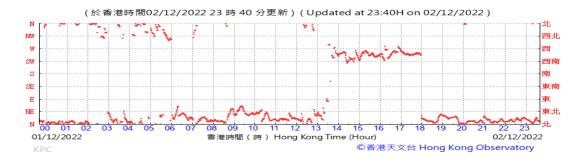




#### Pressure:



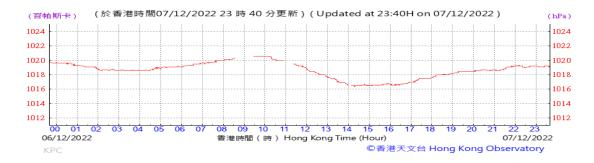
### Wind Direction:







#### Pressure:



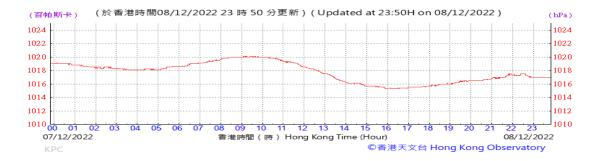
### Wind Direction:



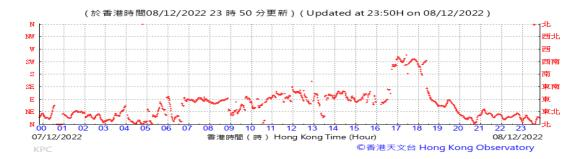


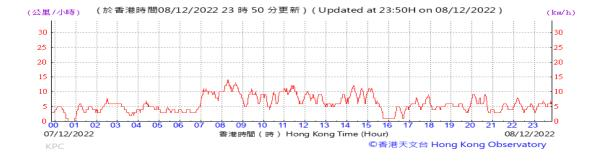


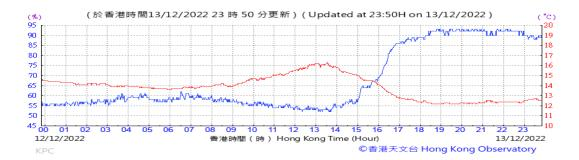
### Pressure:



### Wind Direction:



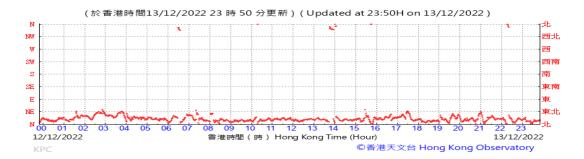




#### Pressure:



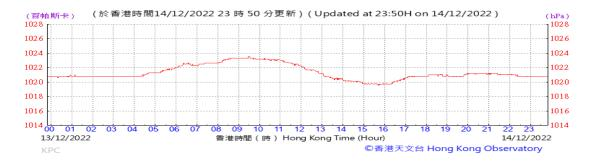
### Wind Direction:



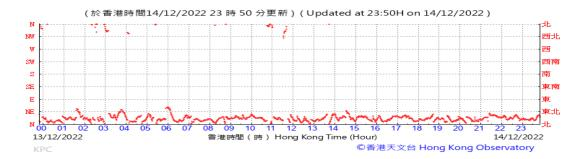


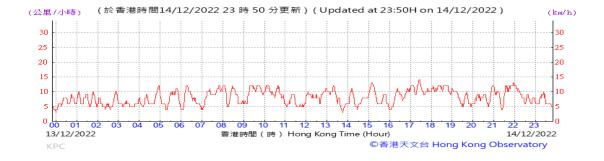


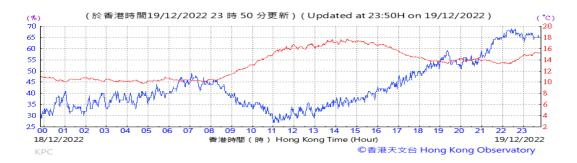
#### Pressure:



### Wind Direction:



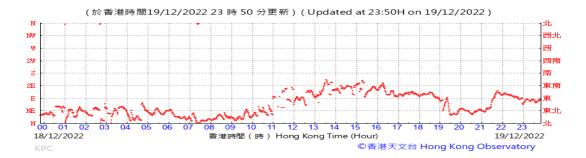




### Pressure:



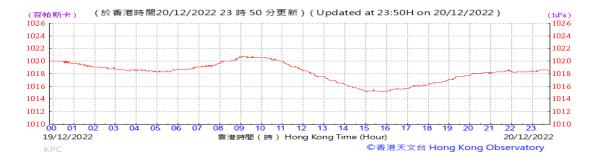
### Wind Direction:



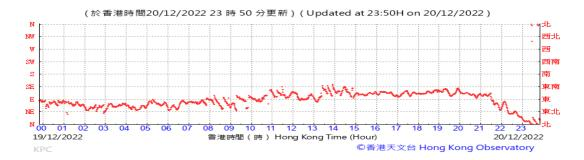




#### Pressure:



### Wind Direction:







### Pressure:



### Wind Direction:



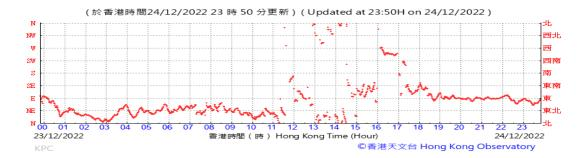




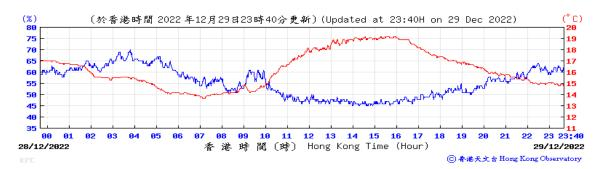
### Pressure:



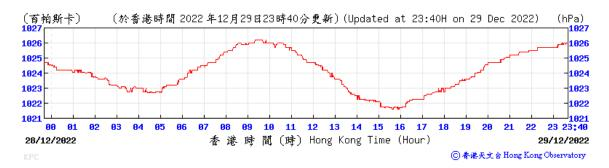
### Wind Direction:







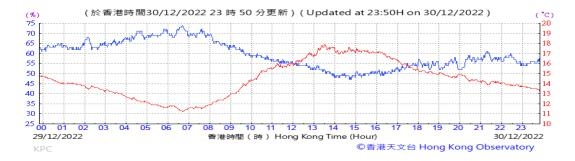
#### Pressure:



#### Wind Direction:







### Pressure:



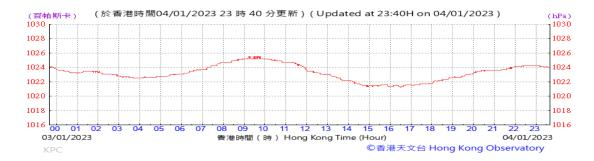
### Wind Direction:



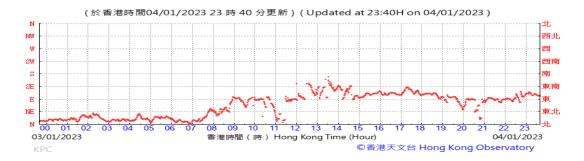


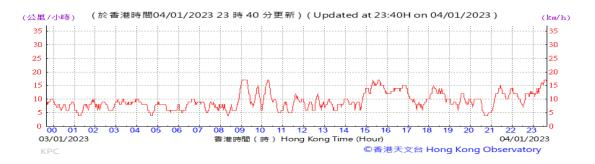


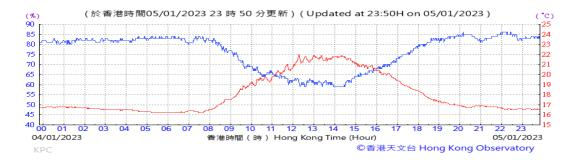
#### Pressure:



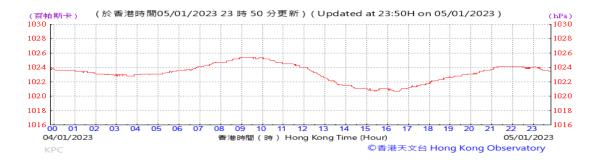
### Wind Direction:



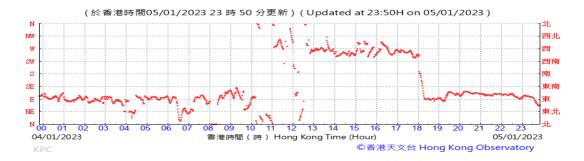




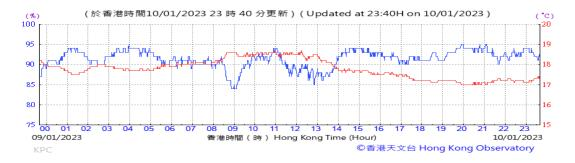
#### Pressure:



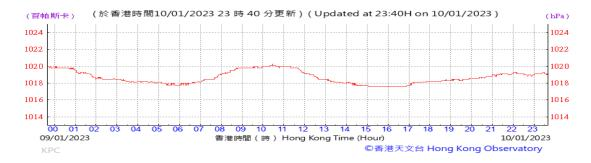
### Wind Direction:



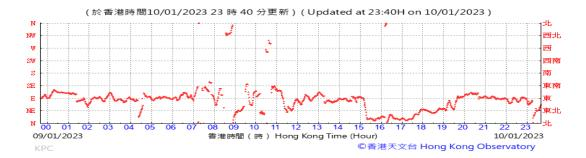




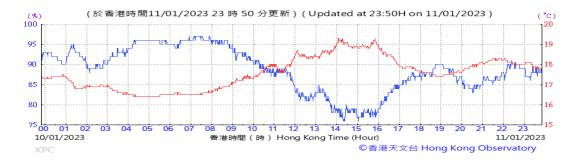
#### Pressure:



### Wind Direction:





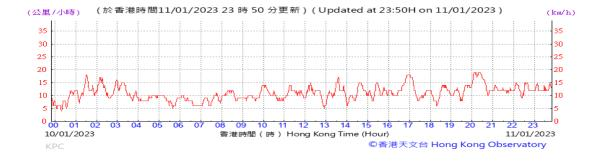


### Pressure:



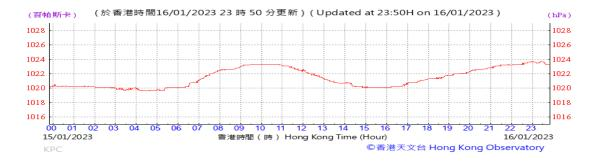
### Wind Direction:



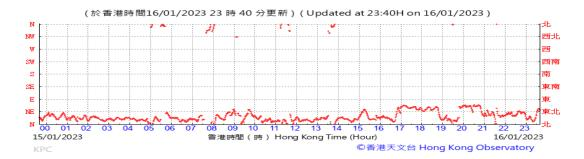


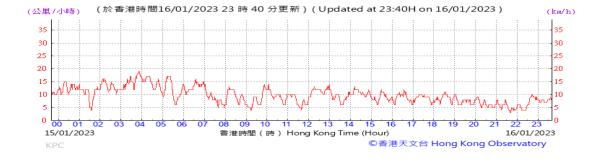


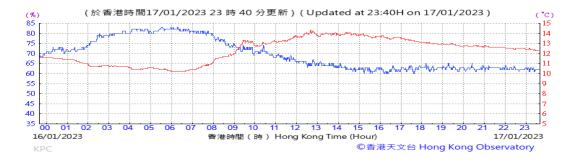
#### Pressure:



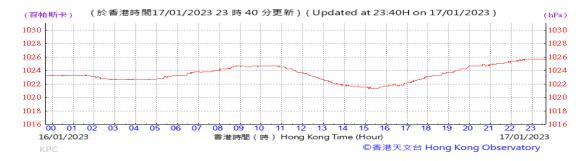
### Wind Direction:



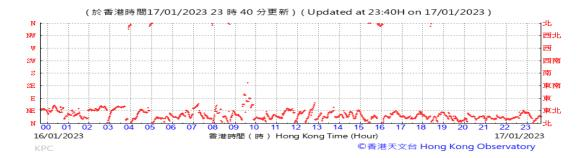




#### Pressure:



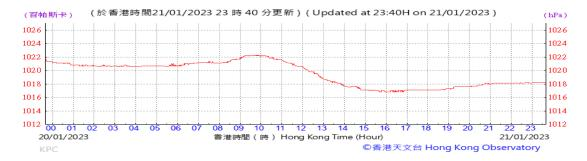
### Wind Direction:



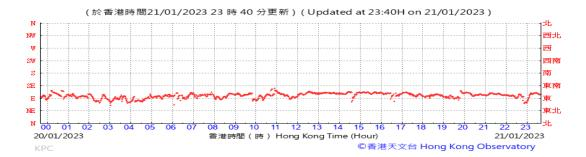


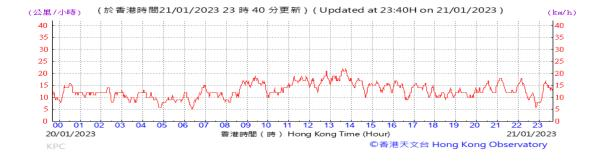


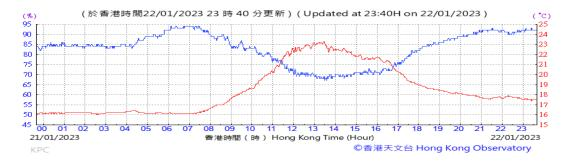
#### Pressure:



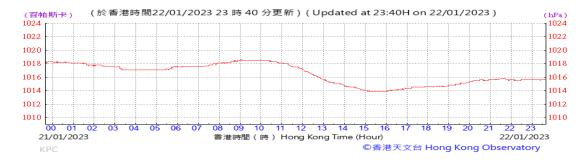
### Wind Direction:



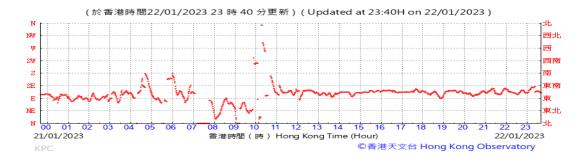




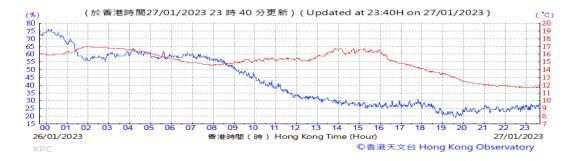
### Pressure:



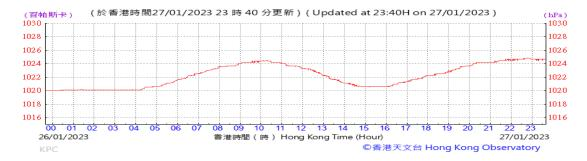
### Wind Direction:



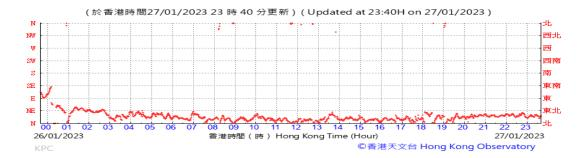


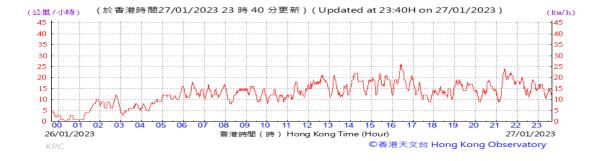


#### Pressure:



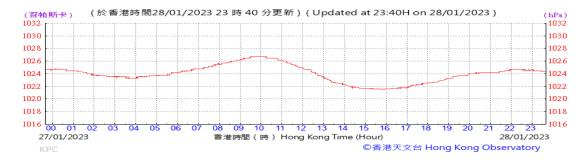
### Wind Direction:







### Pressure:



### Wind Direction:

